

Assessing Community Aspirations for the Redevelopment of Marine Parade, New
Brighton

## Contents





Prioritizing road safety for a secure and livable community:

8.

9.

10.

11.

Community ranking 9 sub-themes from most (1st) to least importance (9th):

Figure 1

Distribution of Rankir m r


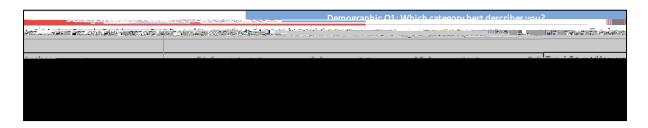


Table 2

Average ranking for each key concern, deconstructed into locational demographics.

Table 4

Percentages of how much each demographic agrees with each statement regarding parking levels.



Agreeability for 30km speed limits, additional pedestrian crossings, and decreased road width:

Reducing Speed Limit to 30km

Adding Pedestrian Crossings

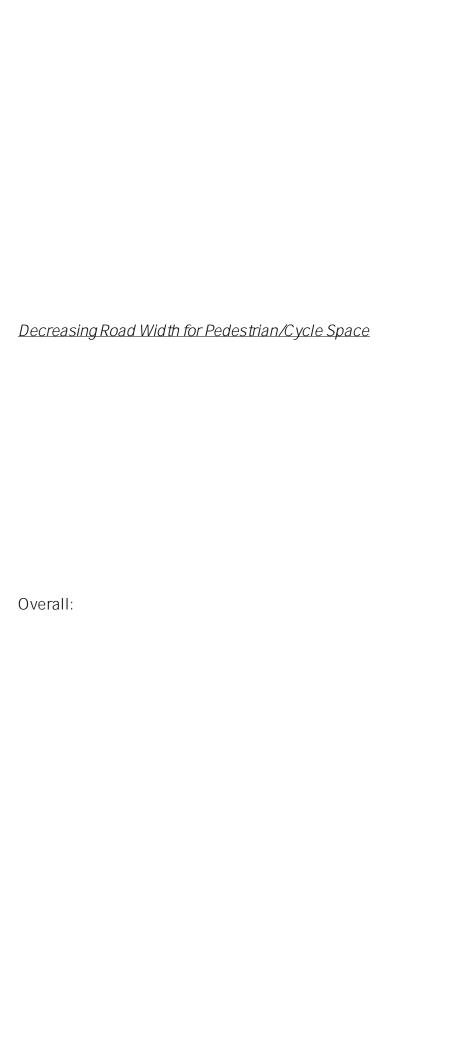


Table 5
Percentage and number breakdown of how agreeable each individual is towards
statements about speed limits, pedestrian crossings, and road width.
Public Participation for Plan A and B:

_	_		
Re <sup>·</sup>	Fa.	 ~ ~	
$\kappa \omega$	$\omega$	111	$\sim$
I \ \		 11	. ( , , )

Environmental Development, 46

International Journal of Injury Control and Safety Promotion,

Journal of the American Institute

of Planners, 35

Preventive Medicine, 123

Edward Elgar Publishing EBooks

SSM-

The

Qualitative Report, 29

Journal of

Transport & Health, 3

Planning
Meeting Community Needs
Budget Constraints

Cycle lanes additional walkways
Freedom campers
Active recreation

Accessibility

